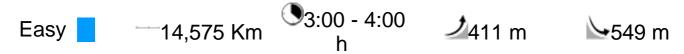
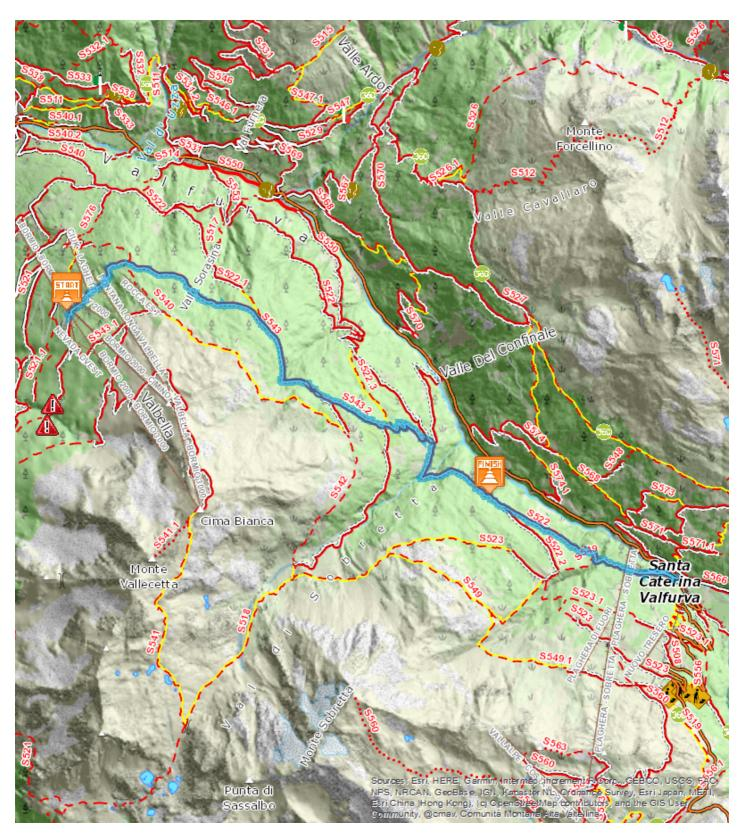


Bormio 2000 - Santa Caterina Valfurva con joelette









Start: Arrival:

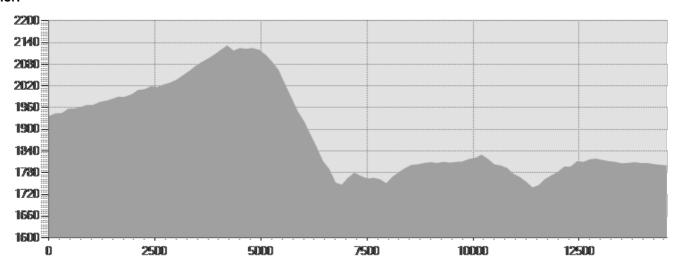
Equipment required:

Difficulty description:

Parking Area:

Мар:

Author:




TECHNICAL DATA

Length	- 14,575 Km	Skill	_
Duration	3 :00 - 4:00 h	Condition	
Uphill height difference	⊿ 411 m	Effort	res
height difference downhill	▶ 549 m	Natural pavement	96%
Maximum slope uphill	13%	Asphalt pavement	4%
Maximum slope downhill	№ 26%	Cobblestones	0%
Minimum and maximum quota	2131 m	Equipped trail	0%
	1738 m	Scree pavement	0%
		Other types of pavements	0%
Period Journey	Giugno - Settembre	Not available data	0%

PHOTO GALLERY



Bormio 2000



Percorso

This publication is for information purposes only. We recommend you consult and check the weather forecast and snow conditions before every excursion.