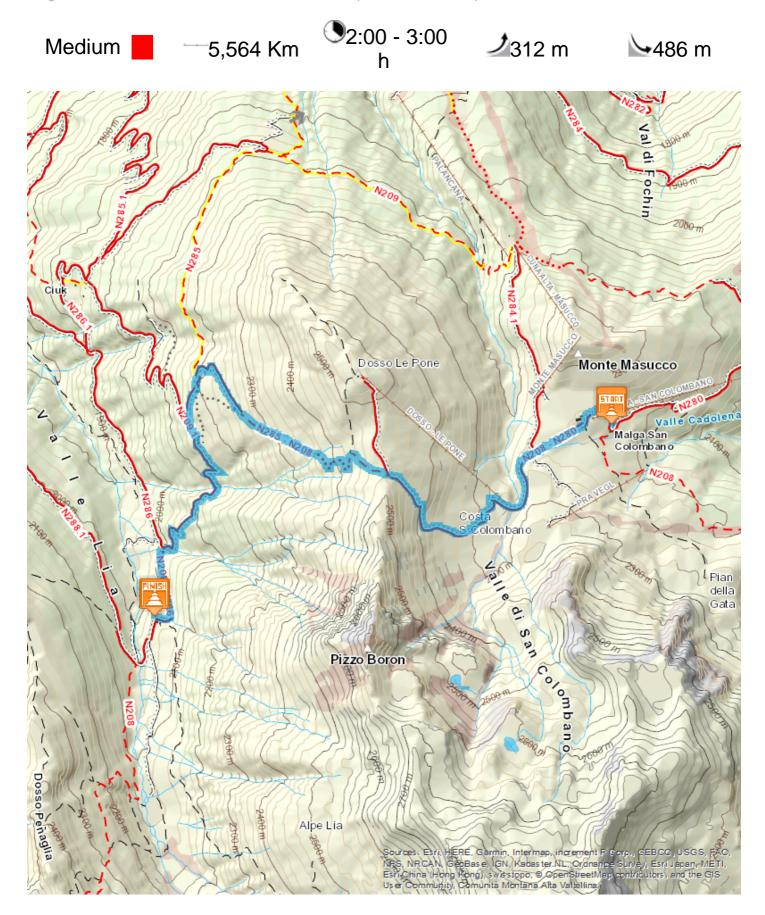




Malga San Colombano - Chiesa San Colombano - Prei - Alpe Boron - Ristoro Alpe Boron





From the San Colombano refuge climb west along path N280. After the Church of San Colombano, in the village of Prei, continue along path N208 to join path N286, then on to the Alpe Boron. This path is on a road with natural scenic points at Prei and at San Colombano. At the beginning of the ascent that leads up to the small church of San Colombano there is a spring, one of the Springs of San Carlo, which, according to pagan belief, had extraordinary healing powers. During the Christian era, the small temple there was rededicated to St. Colombanus, the bringer of fertility: many women came as pilgrims seeking a cure for infertility. Legend tells of a woman who, after her pilgrimage, was blessed with the ability to have children. After the birth of the sixth child she returned to the church to thank the saint and ask him to suspend the blessing.

Church of San Colombano. The Church of San Colombano, rebuilt in 1665, is located at an altitude of 2,500 metres on the rise marking the boundary between Bormio and Valdidentro. The church has a single nave with a pentagonal apse and trussed ceiling.

Start: Malga San Colombano Arrival: Ristoro Alpe Boron

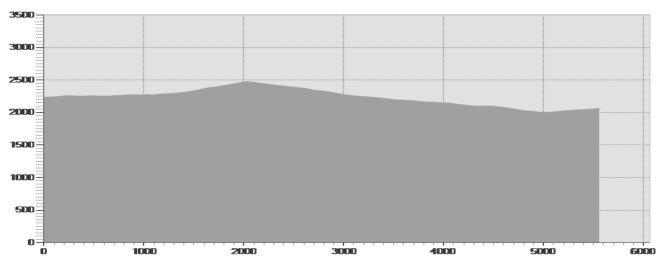
Equipment required:

Difficulty description:

Parking Area:

Map:Bike and Trekking Map Alta Valtellina n° 3


Author:



TECHNICAL DATA

Length	5,564 Km	Skill ***	
Duration	9 2:00 - 3:0	00 h Condition	
Uphill height difference	⊿ 312 m	Effort	
height difference downhill	∠ 486 m	Natural pavement	100%
Maximum slope uphill	№ 33%	Asphalt pavement	0%
Maximum slope downhill	№ 14%	Cobblestones	0%
	2477 m	Equipped trail	0%
Minimum and maximum quota	2000	Scree pavement	0%
	2006 m	Other types of pavements	0%
Period Journey	Giugno - Settembre	e Not available data	0%

PHOTO GALLERY



Prei



Chiesetta di San Colombano

This publication is for information purposes only. We recommend you consult and check the weather forecast and snow conditions before every excursion.