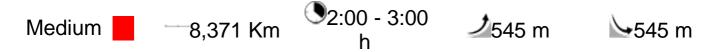
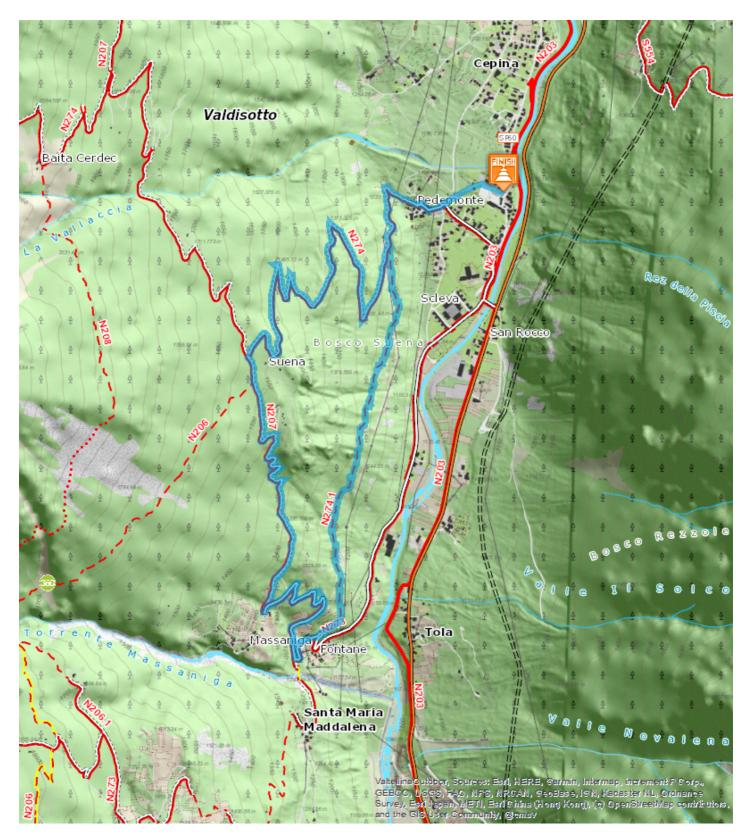




Cepina - Pedemonte - Suena - Molini - Fontane - Pedemonte - Cepina







Starting from the parking area by the Valdisotto town hall at Cepina, take path N274 to Pedemonte and, after a sharp bend to the right, continue along the trail through a dense forest until you approach the mountain huts of Suena. From here continue on path N207 to Molini, where you join the paved road. Trails N207N273 now lead to the village of Fontane. The path continues straight along path N274.1 through the forest and back to Pedemonte and the parking area by the town hall. The tour consists mostly of dirt roads with a small part along paved roads.

Cepina This is the largest settlement in terms of inhabitants in the municipality of Valdisotto and is home to the town hall. Cepina follows the River Adda downstream while upstream it extends into small and very old rural hamlets Pedemonte, Pozzaglio, Valcepina.

Start:Cepina Arrival:Cepina

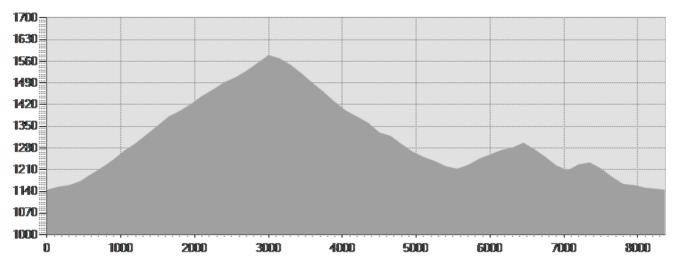
Equipment required:

Difficulty description:

Parking Area:

Map:Bike and Trekking Map Alta Valtellina n° 4

Author:



TECHNICAL DATA

Length	8,371 Km	Skill	**	
Duration	9 2:00 - 3:00 h	Condition	**	
Uphill height difference	⊅ 545 m	Effort	**	
height difference downhill	545 m	Natural pavement		80%
Maximum slope uphill	20%	Asphalt pavement		20%
Maximum slope downhill	№ 22%	Cobblestones		0%
Minimum and maximum quota	1580 m	Equipped trail		0%
	4444	Scree pavement		0%
	1144 m	Other types of pavemen	nts	0%
Period Journey	Giugno - Ottobre	Not available data		0%

PHOTO GALLERY



Di corsa lungo il percorso nel bosco Suena



La chiesa di Santa Maria Assunta

This publication is for information purposes only. We recommend you consult and check the weather forecast and snow conditions before every excursion.