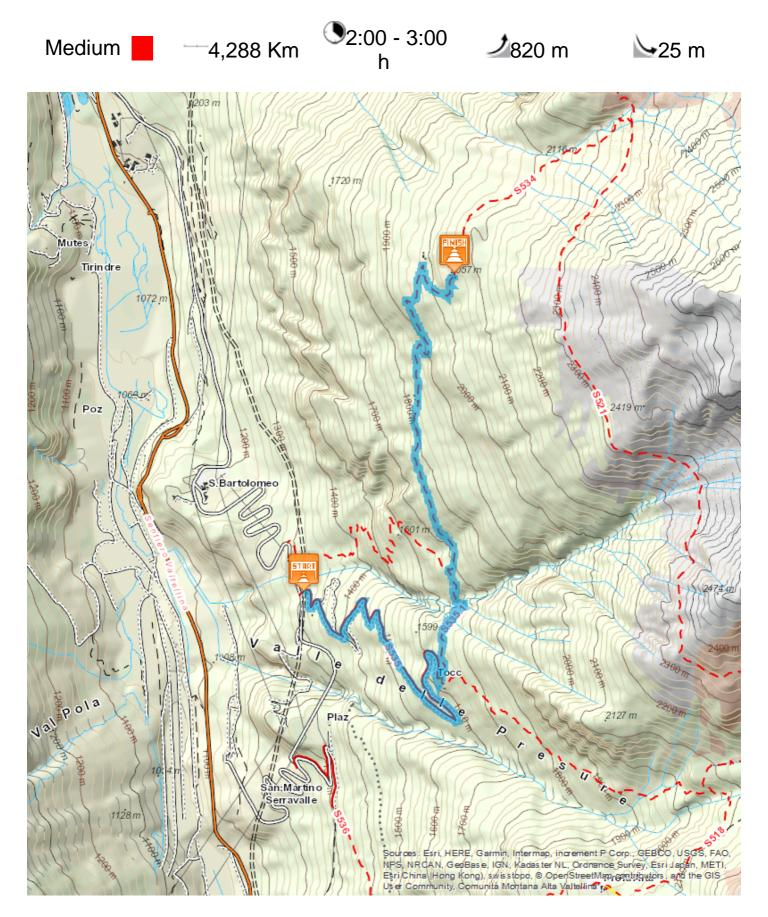




Boss - Prades - Le Presure - Oultoir





The walk starts in Valdisotto at Boss above San Bartolomeo, near the artificial tunnel, and ascends path S534 then crosses the Mala stream and enters the forest. The path is quite steep up to Prades and some stretches require keeping close to the rocks above drops of several dozen metres the path is not recommended for those suffering from vertigo. From here the trail becomes flatter and continues through dense forest. You then pass Presure and continue up to Oultoir, where you can see rustic mountain huts surrounded by wide grasslands with various types of livestock grazing. Slender trees dominate the area.

The forests of Alta Valtellina The extensive forests of Alta Valtellina leave no doubt as to human conservation measures in this regard over the centuries. Wood, while plentiful, was not to be wasted: collecting even dry wood required a permit.

Start:Boss Arrival:Oultoir

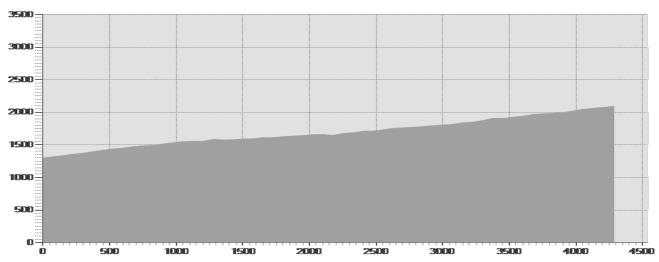
Equipment required:

Difficulty description:

Parking Area:

Map:Bike and Trekking Map Alta Valtellina n° 5

Author:

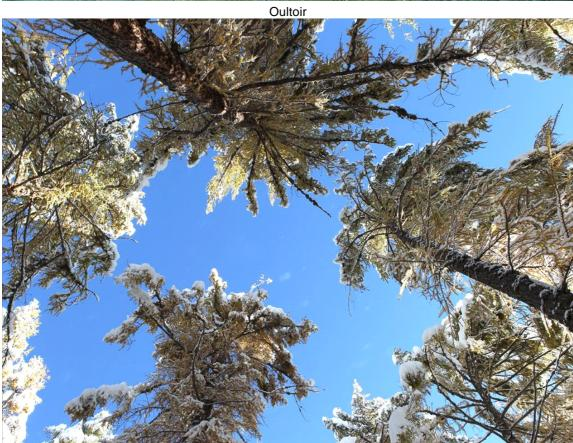


TECHNICAL DATA

Length		4,288 Km	Skill	****	
Duration	9 2	2:00 - 3:00 h	Condition	***	
Uphill height difference	1 8	820 m	Effort	***	
height difference downhill	□ 2	25 m	Natural pavement		100%
Maximum slope uphill	& e	61%	Asphalt pavement		0%
Maximum slope downhill	*	10%	Cobblestones		0%
Minimum and maximum quota	2	2093 m	Equipped trail		0%
		1318 m	Scree pavement		0%
			Other types of pavemen	ts	0%
Period Journey		Giugno - Settembre	Not available data		0%

PHOTO GALLERY





This publication is for information purposes only. We recommend you consult and check the weather forecast and snow conditions before every excursion.

Boschi