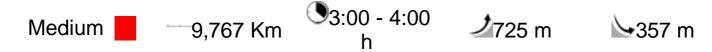
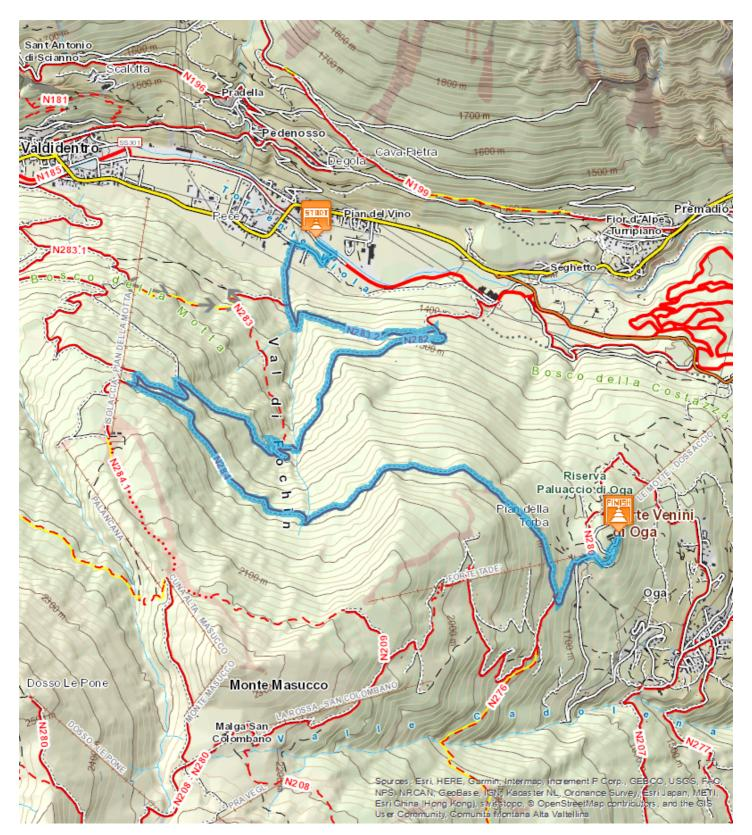




Baita Noa - Fochin (N282)- Riserva del Paluaccio di Oga (N284) - Forte di Oga







From the village of Baita Noa in Valdidentro, the starting point for crosscountry skiing trails and the location of the Biathlon Centre, you head west for a little over a kilometre on the bike trail until you reach the junction with path N282 up to the mountains of Fochin. Take the trail which ascends quite steeply through woods. After the Fochin Valley there are a few bends until the path meets the cable car up from Isolaccia to the village of Conca Bianca. From there a flat path N284 traverses Monte Masucco until you reach al Forte, where you can visit the Paluaccio Nature Reserve and the Oga Fortress.

Biathlon in Valdidentro. The only facility of its kind in Lombardy, the shooting range consists of 30 electronic silhouettes with targets at 50 m from the firing points. It is regularly tested and hosts events at national and international level.

Start:Baita Noa Arrival:Forte di Oga

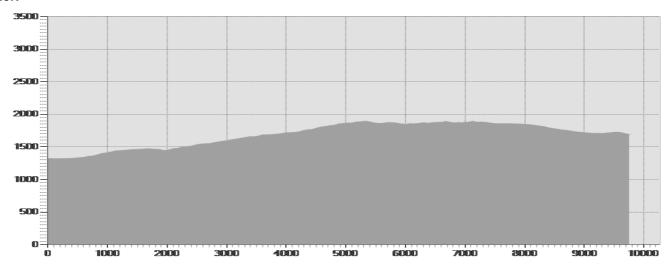
**Equipment required:** 

Difficulty description:

Parking Area:

Map:Bike and Trekking Map Alta Valtellina n° 3

## Author:



## **TECHNICAL DATA**

Length	9,767 Km	Skill	***	
Duration	3:00 - 4:00 h	Condition	***	
Uphill height difference	⊿ 725 m	Effort	***	
height difference downhill	<b>∽</b> 357 m	Natural pavement		93%
Maximum slope uphill	<b>½</b> 28%	Asphalt pavement		7%
Maximum slope downhill	<b>23</b> %	Cobblestones		0%
Minimum and maximum quota  Period Journey	1896 m	Equipped trail		0%
	1320 m	Scree pavement		0%
		Other types of pavement	nts	0%
	Giugno - Settembre	Not available data		0%

## PHOTO GALLERY



La Riserva del Paluaccio



Biathlon in Valdidentro

This publication is for information purposes only. We recommend you consult and check the weather forecast and snow conditions before every excursion.