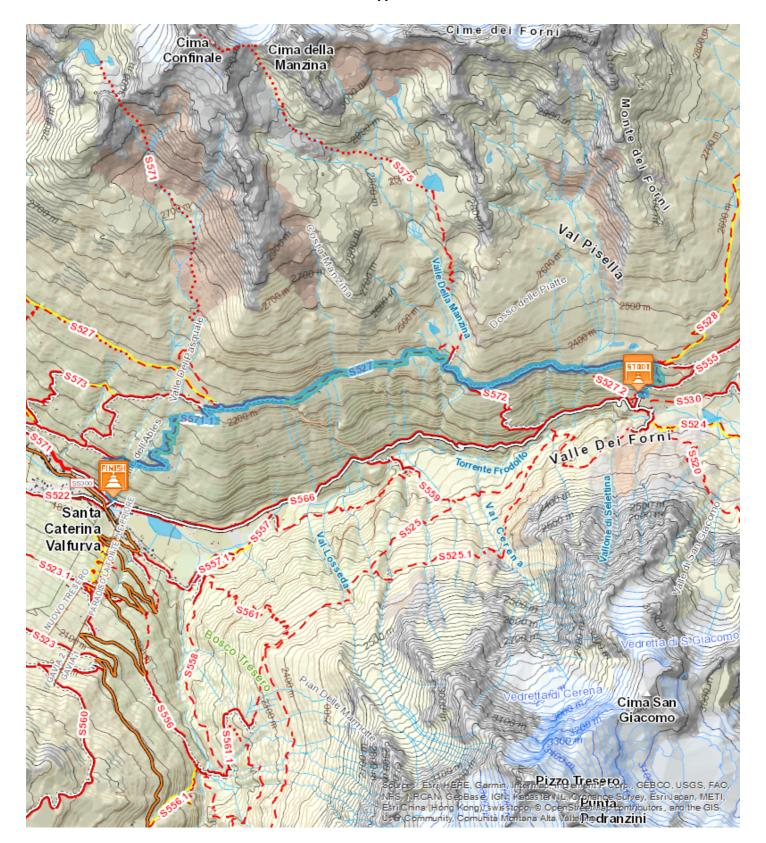




Forni - Baite dei Forni - Ables - Monich - Bacero - Li Nanza - Santa Caterina





From the Ghiacciaio dei Forni Hotel take paths S528 and S555 up through an unspoilt forest of Swiss pine, one of the finest in the Stelvio National Park. Above the Baite dei Forni the trail levels off and heads west on a service road to the mountain huts of Pradaccio di Sopra. Continue along path S527, passing the Baite di Raseit, until you reach the Baite dell'Ables where you can take a break. The path winds through meadows, with excellent views over Valfurva and the Valle dei Forni, dominated by the magnificent pyramid of Monte Tresero. You might spot some of the magnificent golden eagles that frequent the area. From the Baite dell'Ables begin the descent on path S571.1, passing the mountain huts at Monich, Bacero and Li Nanza and back to Santa Caterina.

The golden eagle The symbol of the Stelvio National Park, the eagle is considered as the monarch of the skies. Powerful and ruthless, in the past it was also feared by the inhabitants of the Alta Valtellina. The birds were accused of carrying off chickens, lambs and even babes in swaddling clothes.

Start:Forni Arrival:Santa Caterina

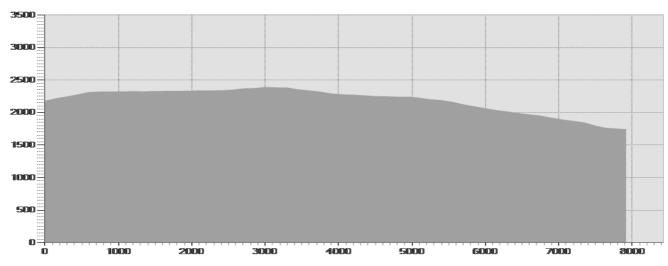
**Equipment required:** 

Difficulty description:

Parking Area:

Map:Bike and Trekking Map Alta Valtellina n° 6

## Author:




## **TECHNICAL DATA**

Length	7,921 Km	Skill	***	
Duration	<b>1:00 - 2:00 h</b>	Condition	**	
Uphill height difference	∠ 216 m	Effort	***	
height difference downhill	<b>→</b> 654 m	Natural pavement		100%
Maximum slope uphill	<b>½</b> 25%	Asphalt pavement		0%
Maximum slope downhill	<b>№</b> 16%	Cobblestones		0%
Minimum and maximum quota	2390 m	Equipped trail		0%
	4740	Scree pavement		0%
	1740 m	Other types of paveme	nts	0%
Period Journey	Giugno - Ottobre	Not available data		0%

## PHOTO GALLERY



Crocifisso lungo il percorso: una preziosa testimonianza religiosa



Il ghiacciaio dei Forni



Ruscelli di acqua limpida corrono lungo i pascoli

This publication is for information purposes only. We recommend you consult and check the weather forecast and snow conditions before every excursion.