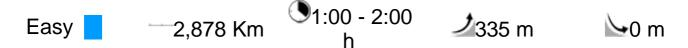
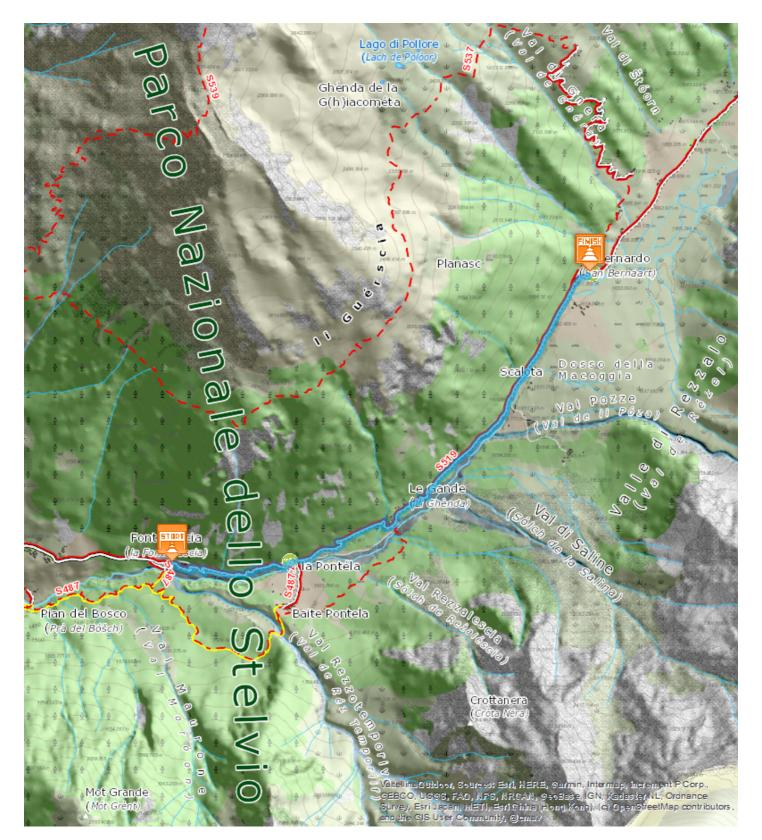




Fontanaccia - Ponte'la - Le Gande - San Bernardo







Shortly after the village of Fumero is the large parking area of Fontanaccia. A military mule track from the Great War S519 goes up the valley to the left of the Rezzalasch stream and you soon reach the wooden bridge of La Pontela with beautiful mountain huts, one of the most picturesque settlements in the valley. Continuing through the valley you come to the intake of aqueduct to Sondalo hospital and the mountain huts of Li Ghenda, located at the foot of a landslide of large granite boulders. After Picac the forest of spruces gives way to larch and then the wide plateau of San Bernardo. You are surrounded by a landscape with numerous alpine pastures and ancient wooden mountain huts, some still well preserved: Li Salina, Teat, La Macogia and San Bernardo, featuring the small church of the same name.

Church of San Bernardo The church was built in 1672 at Ruinaccio to meet the demands of the inhabitants of Frontale and Fumero who would spend the summer on the pastures of the Val di Rezzalo and wanted to take part in mass and have a place to pray without having to go to the distant village churches.

Start:Fontanaccia Arrival:San Bernardo

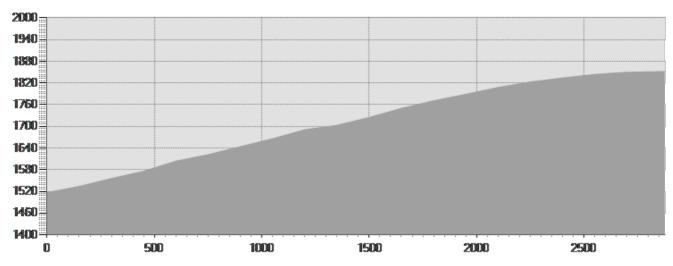
Equipment required:

Difficulty description:

Parking Area:

Map:Bike and Trekking Map Alta Valtellina n° 5

Author:



TECHNICAL DATA

Length	2,878 Km	Skill	****	
Duration	1:00 - 2:00 h	Condition	***	
Uphill height difference	⊿ 335 m	Effort	**	
height difference downhill	○ 0 m	Natural pavement		100%
Maximum slope uphill	19%	Asphalt pavement		0%
Maximum slope downhill	№ 0%	Cobblestones		0%
Minimum and maximum quota	1852 m	Equipped trail		0%
	4504	Scree pavement		0%
	1534 m	Other types of paveme	nts	0%
Period Journey	Giugno - Ottobre	Not available data		0%

PHOTO GALLERY




Tipiche baite di montagna




In mountain bike verso la piana di San Bernard




Attraversamento ruscello: a volte bisogna scendere dalla bici!



I tipici ponticelli di montagna, in legno



Vista della valle sottostante



La chiesa nella piana di San Bernard

This publication is for information purposes only. We recommend you consult and check the weather forecast and snow conditions before every excursion.