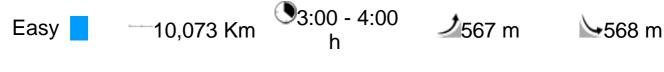
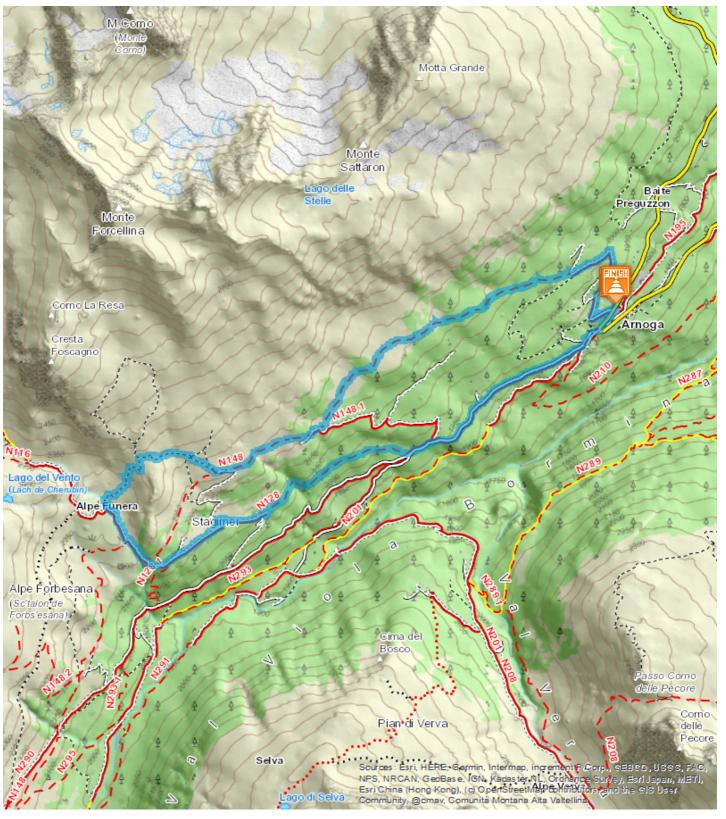




Albergo Viola - Sattarona - Funera - Albergo Viola







Opposite the Hotel Viola, in Arnoga in Valdidentro, take path N148 and after two turns uphill you reach Baite Cagnol, a typical rural settlement. The path continues uphill, first through a forest and then through pastures, offering excellent views of the surrounding mountains: San Colombano, Cima Piazzi, Corno Sinigaglia, Corno Dosde' and Cima Viola. At the crossroads in the village of Soleir, ascend an unmarked sheep track that leads close to the village of Sattarona, where you can enjoy breathtaking views over the valley and towards the Val Verva. From here continue along path N128 via Stagimei and start descending through pastures and meadows. Return on path N290, the main bridleway for Val Viola and Arnoga, the home of the Dog Sledding Centre. There are guided snowshoe tours on this route in winter.

Dog sledding in Alta Valtellina. Dog sledding has been offered in Alta Valtellina since December 2002. The Arnoga Dog Sledding Centre organises courses and excursions, both in winter with dog sleds and in summer with dogs pulling carts.

Start: Albergo Viola Arrival: Funera

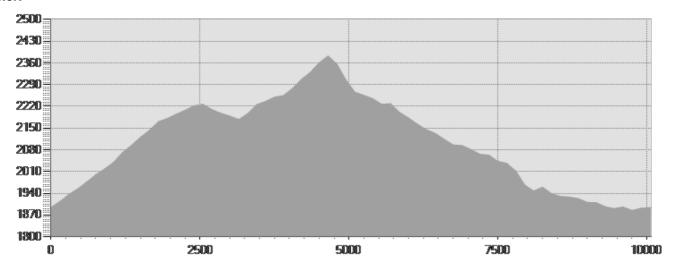
**Equipment required:** 

Difficulty description:

Parking Area:

Map:Bike and Trekking Map Alta Valtellina n° 3

## Author:



## **TECHNICAL DATA**

Length	10,073 Km	Skill	***	
Duration	3:00 - 4:00 h	Condition	***	
Uphill height difference	⊿ 567 m	Effort	***	
height difference downhill	→ 568 m	Natural pavement		80%
Maximum slope uphill	£ 21%	Asphalt pavement		20%
Maximum slope downhill	<b>34%</b>	Cobblestones		0%
Minimum and maximum quota  Period Journey	2384 m	Equipped trail		0%
	1885 m	Scree pavement		0%
		Other types of paveme	nts	0%
	Gennaio - Dicembre	Not available data		0%

## PHOTO GALLERY



Panoramica sulla Val Viola



Sleddog in Alta Valtellina

This publication is for information purposes only. We recommend you consult and check the weather forecast and snow conditions before every excursion.