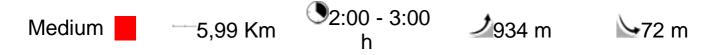
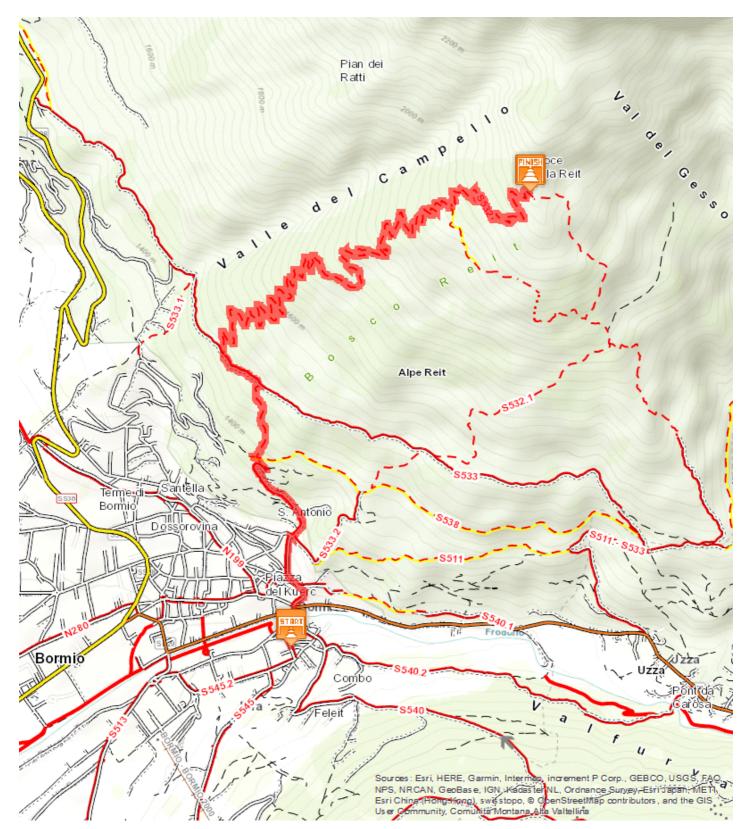




Piazza di Combo - Santelon - Ca' Bianca - Croce della Reit







From Piazza di Combo cross the Combo bridge, proceed along the Ripa Guardia Nazionale and via Castello and take path S532 until you reach path S533 for Pedemontana della Reit. Keeping left for 200 metres, you see the track that leads to the Cross of Reit. The walk, although very steep in places, is on a welltrodden path with numerous numbered bends through a forest of fir and larch, Scots pines and mountain pines as you ascend. The view from the Cross encompasses the whole valley and extends from the Valfurva to Valdidentro. Immediately above, past the tree line, is the majestic Dolomite stone wall of Monte Reit, where herds of deer, ibex, etc. can often be seen. Descent is possible via the same path or via Uzza and Pramezzano.

The first cross, on a ridge of detritus, was raised by the people of Bormio at the beginning of the 1900s to commemorate the new century, but in 2006 it was destroyed by violent winds. As it had become a symbol of devotion it was restored in September 2008.

Start:Piazza di Combo Arrival:Croce della Reit

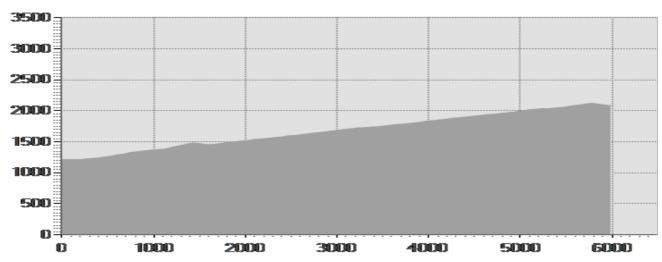
Equipment required:

Difficulty description:

Parking Area:

Map:Bike and Trekking Map Alta Valtellina n. 4

Author:



TECHNICAL DATA

Length	5,99 Km	Skill	***	
Duration	9 2:00 - 3:00 h	Condition	***	
Uphill height difference	⊿ 934 m	Effort	***	
height difference downhill	→ 72 m	Natural pavement		91%
Maximum slope uphill	№ 38%	Asphalt pavement		9%
Maximum slope downhill	№ 29%	Cobblestones		0%
Minimum and maximum quota	2126 m	Equipped trail		0%
	4220	Scree pavement		0%
	1220 m	Other types of paveme	nts	0%
Period Journey	Giugno - Settembre	Not available data		0%

PHOTO GALLERY



Vista su Bormio



Croce della Reit

